Text2Earth: Unlocking Text-driven Remote Sensing Image Generation with a Global-Scale Dataset and a Foundation Model

Chenyang Liu, Keyan Chen, Rui Zhao, Zhengxia Zou, Senior Member, IEEE, and Zhenwei Shi*, Senior Member, IEEE

Beihang University

Abstract-Recently, generative foundation models have significantly advanced large-scale text-driven natural image generation and have become a prominent research trend across various vertical domains. However, in the remote sensing field, there is still a lack of research on large-scale text-to-image (text2image) generation technology. Existing remote sensing image-text datasets are small in scale and confined to specific geographic areas and scene types. Besides, existing text2image methods have struggled to achieve global-scale, multi-resolution controllable, and unbounded image generation. To address these challenges, this paper presents two key contributions: the Git-10M dataset and the Text2Earth foundation model. Git-10M is a global-scale image-text dataset comprising 10 million imagetext pairs, 5 times larger than the previous largest one. The dataset contains essential resolution information and covers a wide range of geographic scenes and contains essential geospatial metadata, significantly surpassing existing datasets in both size and diversity. Building on Git-10M, we propose Text2Earth, a 1.3 billion parameter generative foundation model based on the diffusion framework to model global-scale remote sensing scenes. Text2Earth integrates a resolution guidance mechanism, enabling users to specify image resolutions. A dynamic condition adaptation strategy is proposed for training and inference to improve image generation quality. Text2Earth not only excels in zero-shot text2image generation but also demonstrates robust generalization and flexibility across multiple tasks, including unbounded scene construction, image editing, and cross-modal image generation. This robust capability surpasses previous models restricted to the basic fixed size and limited scene types. On the previous text2image benchmark dataset, Text2Earth outperfoms previous models with a significant improvement of +26.23 FID and +20.95% Zero-shot Cls-OA metric. Our project page is https://chen-yang-liu.github.io/Text2Earth/

Index Terms—Remote Sensing, Global-scale, Text-to-Image Generation, Foundation models, and Multimodality.

The work was supported by the National Natural Science Foundation of China under Grant 62125102, 624B2017, 62471014, and U24B20177, the National Key Research and Development Program of China under Grant 2022ZD0160401, the Beijing Natural Science Foundation under Grant JL23005, and the Fundamental Research Funds for the Central Universities. (Corresponding author: Zhenwei Shi (e-mail: shizhenwei@buaa.edu.cn))

Chenyang Liu, Keyan Chen, and Zhenwei Shi are with the Image Processing Center, School of Astronautics, with the State Key Laboratory of Virtual Reality Technology and Systems, Beihang University, Beijing 100191, China, and also with the Shanghai Artificial Intelligence Laboratory, Shanghai 200232, China.

Chenyang Liu is also with Shen Yuan Honors College of Beihang University, Beijing 100191, China.

Rui Zhao is with the Department of Electrical and Computer Engineering, National University of Singapore, Singapore 117583.

Zhengxia Zou is with the Department of Guidance, Navigation and Control, School of Astronautics, Beihang University, Beijing 100191, China, and also with Shanghai Artificial Intelligence Laboratory, Shanghai 200232, China.

I. INTRODUCTION

Recently, generative foundation models have significantly advanced large-scale text-driven natural image generation and have become a prominent research trend across various vertical domains [1]–[3], including medical imaging, autonomous driving, and virtual reality. These foundation models have demonstrated impressive image generation capabilities from large-scale image-text datasets, enabling them to produce large amounts of high-quality images. However, in the remote sensing field, there is still a lack of research on the large-scale text-to-image (text2image) generation technology based on foundation models [4]–[6]. This research holds considerable significance and application value, particularly in areas such as imaging simulation, virtual remote sensing scene construction, and data augmentation [7]–[9].

Unlike natural images, remote sensing images possess a unique "God's-eye" perspective, characterized by wide geographical coverage, diverse scenes, and multiple resolutions [10]–[14]. These attributes underscore the necessity of the global-scale, multi-resolution controllable, and unbounded remote sensing text2image generation techniques.

Despite advancements in previous studies, significant challenges remain: 1) Dataset Limitations: As illustrated in Fig. 1 and Table I, existing remote sensing image-text datasets are small-scale and lack sufficient diversity, such as UCM [15] and RSICD [16]. These datasets are typically confined to specific geographic areas and scene types. Moreover, these datasets usually consist of simple image-text pairs without crucial resolution information [7], restricting the flexibility of text2image generation in real-world scenarios that require images with specified resolutions. 2) Model Limitations: Previous models have employed techniques like Generative Adversarial Networks (GANs) and Transformer to improve generation quality. However, these models struggle to adequately capture the complex structured geographical features inherent in globalscale remote sensing scenes. Meanwhile, they overlook the resolution-specific characteristics inherent in remote sensing imagery. This often results in the generation of images with uncertain resolutions, rather than tailored to user-specified needs. Moreover, these models are restricted to basic fixed-size text2image generation, lacking the capability as foundation models to generalize across multiple text-driven generation tasks (e.g., unbounded scene construction and image editing),

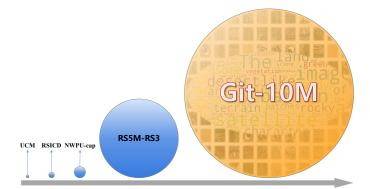


Fig. 1. Comparison between previous remote sensing text2image datasets and our Git-10M dataset.

making them less versatile for real-world applications.

In this paper, we aim to advance remote sensing text2image generation towards global-scale scene generation, multiresolution controllability, and unbounded large-size image synthesis through two primary contributions: a large-scale dataset and a powerful generative foundation model. To overcome the limitations of existing datasets, we developed the Git-10M dataset, a Global-scale image-text dataset comprising 10 million image-text pairs, which is 5 times larger than the previous largest dataset. Surpassing previous datasets, Git-10M encompasses a diverse range of global geographical scenes, including cities, forests, and mountains, while also containing rich metadata such as image resolution and geographic location. This comprehensive diversity empowers the model trained on Git-10M to generate realistic and globalscale images across various geographic scenes.

Building upon the Git-10M dataset, we propose Text2Earth, a 1.3 billion parameter generative foundation model based on the diffusion framework [17], [18] to model global-scale remote sensing scenes. To efficiently generate large-scale remote sensing images, Text2Earth employs a VAE to compress images into a compact feature space. By performing the diffusion process in this feature space instead of conventional pixel space, Text2Earth significantly reduces computational overhead while preserving the image fidelity, making it wellsuited for unbounded large-scale scene generation. To facilitate textual understanding, Text2Earth employ the OpenCLIP ViT-H encoder [19] for robust and nuanced text representation, which is integrated into the denoising UNet network [20] via the cross-attention mechanism. We propose a resolution guidance mechanism for Text2Earth, addressing previous models' limitations in resolution control. Resolution-specific information is encoded and incorporated into each denoising step of the diffusion process, guiding noise prediction for resolutioncontrolled image generation. Furthermore, a dynamic condition adaptation strategy is proposed to integrate conditional inputs with null conditions to guide the denoising direction during training and inference. This strategy enhances generation quality while enabling the model to maintain performance in the absence of specific textual or resolution inputs.

The structure of the Text2Earth model equipped with 1.3 billion parameters. It consists of some core components: a Vari-

TABLE I Comparison between previous remote sensing text2image datasets and our Git-10M dataset.

Method	Global-Scale	Resolution	Number of Images
UCM [15]	×	X	2.1k
RSICD [16]	×	X	10.9k
NWPU-cap [21]	×	X	31.5k
RS5M-RS3 [22]	-	×	2M
Git-10M	~	~	10M

ational Autoencoder (VAE) for efficient image compression and reconstruction, an OpenCLIP ViT-H text encoder [19] for converting text into high-dimensional semantic embeddings, a resolution embedding module, and a U-Net with the crossattention mechanism for precise noise prediction.

Different from previous methods limited to generating fixed-size images with constrained scene diversity, Text2Earth not only supports resolution-controllable zero-shot text2image generation but also demonstrates robust generalization and flexibility across multiple tasks, including: 1) Zero-shot Text2Image Generation: Text2Earth can generate specific image content based on user-free text input without requiring scene-specific fine-tuning. Additionally, on the previous remote sensing text2image benchmark dataset, Text2Earth surpasses prior models with a significant improvement of +26.23 FID and +20.95% Zero-Shot Cls-OA metric. 2) Unbounded Remote Sensing Scene Construction: Text2Earth enables the unbounded generation of remote sensing scenes with a consistent spatial resolution through iterative user's text input, overcoming the fixed-size constraints of previous models. This functionality is ideal for creating expansive geographic visualizations. 3) Remote Sensing Image Editing: Text2Earth supports advanced editing tasks such as inpainting, cloud removal, and localized content modification, making it a versatile tool for interactive image editing. 4) Crossmodal Image Generation: Text2Earth has learned extensive knowledge and universal image generation capabilities from large-scale remote sensing data. These capabilities allow it for efficient transfer to diverse cross-modal image generation tasks, such as text-driven multi-modal image generation (e.g., NIR or SAR images), and image-to-image translation.

Our contributions can be summarized as follows:

- **Global-Scale Dataset**: We present Git-10M, the largestscale remote sensing image-text dataset, featuring extensive geographical diversity and metadata. It overcomes the limitations of previous small-scale datasets and provides a robust foundation for training generative models.
- Generative Foundation Model: We develop Text2Earth, a powerful diffusion-based generative foundation model that generates diverse global geographic scenes and multiresolution images, ranging from close-up details to widearea coverage, guided by user-provided textual input.
- Generalization and Flexibility: Text2Earth excels across various tasks, including zero-shot text2image generation, unbounded scene construction, image editing, and

cross-modal image generation. This versatility represents a significant advancement, surpassing previous models restricted to fixed sizes and specific scenes. Besides, On the previous text2image benchmark RSICD dataset, Text2Earth surpasses the previous models with a significant improvement of +26.23 FID and +20.95% Zero-shot Cls-OA metric.

II. RELATED WORK

In this section, we will review the recent advancements in generative foundation models and remote sensing text2image generation, highlighting the limitations of existing research.

A. Generative Foundation Models in the Computer Vision

Generative foundation models (GFMs) have become increasingly influential in the field of computer vision, demonstrating remarkable advancements in the generation and transformation of visual data [3], [23]–[25]. These models, which are based on large-scale pre-training, are designed to capture a broad range of visual concepts and structures from vast datasets, making them versatile for numerous downstream tasks. Current generative models mainly focus on text2image generation. These models are typically built on three architectures: Generative Adversarial Networks (GANs), Autoregressive Transformers, and Diffusion models.

1) GANs-Based Models: GANs, introduced by Goodfellow *et al.* in 2014 [26], are a classic generative model for text2image generation. In a typical GAN-based text2image framework, a generator learns to synthesize images from textual input, while a discriminator evaluates the realism of these images [27]–[32]. The adversarial interplay between these components fosters iterative refinement of generated images.

Reed et al. first used a conditional GAN (cGAN) structure [33] to explore GAN-based text2image generation. Stack-GAN [34] generates high-resolution images in two stages: first by producing a low-resolution image from text, and then refining it to a high-resolution version. AttnGAN [35] introduced an attention mechanism that allowed the model to align specific words in the text with corresponding image regions. MirrorGAN [36] further emphasized bidirectional mapping between text and images to preserve textual coherence. In recent research, GigaGAN [37] expands the model parameters and trains on large-scale data. It incorporates a multi-resolution hierarchical architecture and can generate ultra-high-resolution images at a faster speed. UFOGen [38] combines GANs and diffusion models. It adopts a UNet architecture of the Stable Diffusion [18], enabling it to leverage pre-trained Stable Diffusion for initialization, thereby significantly simplifying the training process. Despite these successes, GAN-based models are often hindered by challenges such as mode collapse and training instability, which can limit their effectiveness in generating diverse and high-quality images [39], [40].

2) Autoregressive Models: Autoregressive models treat image generation as a sequential process. They typically leverage the large-scale Transformer architecture to generate images by sequentially predicting pixels or regions conditioned on preceding outputs and textual inputs [41]–[46]. This approach has demonstrated strong capabilities in text2image generation by modeling the joint distribution of text and image tokens in a shared latent space.

OpenAI's DALL-E [41] laid the foundation for autoregressive text2image models with a two-stage training pipeline. It first trains a dVAE model to discretize the image, and then performs autoregressive modeling on the text and image tokens. Building on this, CogView [42] addresses the instability problem in large-scale autoregressive text2image training by proposing Precision Bottleneck Relaxation and Sandwich Layernorm. Different from decoder-only architecture, Parti [43] introduced an encoder-decoder architecture, treating text2image generation as a translation task, where the encoder processes text while the decoder predicts image tokens. Recent models emphasize efficiency and scalability. VAR [47] proposes a coarse-to-fine "next-scale prediction" mechanism, diverging from traditional "next-token prediction". It achieved superior performance in terms of image quality, inference speed, and scalability compared to diffusion models. ZipAR [48] accelerates autoregressive generation through a training-free parallel decoding framework, exploiting the spatial locality inherent in image data to enhance generation efficiency.

3) Diffusion-Based Models: Diffusion models have gained prominence as a leading approach in generative modeling [17], [49]. They operate by simulating a forward process that progressively corrupts data with noise and a reverse process that incrementally removes the noise, effectively reconstructing the original data [50]. This framework offers advantages such as training stability and the capacity to produce diverse, photorealistic images [23].

GLIDE [51] is a pioneering work comparing CLIP guidance and classifier-free guidance in text-conditional diffusion. DALL-E 2 [52] employs a two-stage approach that generates CLIP embeddings from textual descriptions and decodes these embeddings into detailed images. Stable Diffusion [18] introduces latent space diffusion for generating high-resolution images with reduced computational cost. Based on priors obtained from a large amount of data, it has become one of the most widely used generative foundation models and has enabled applications in domains such as artistic painting [53], [54], text-guided image editing [55], [56], and textto-video [57]-[59]. Recent innovations emphasize enhanced control and interactivity. ControlNet [60] enables spatial and structural control during image generation by integrating additional conditioning inputs. DragDiffusion [61] offers a pointbased interface for precise spatial control, leveraging the power of pretrained diffusion models and latent space optimization at a single and carefully selected time step.

B. Remote Sensing Text2Image Generation

Remote sensing text2image generation task was first explored by Bejiga *et al.* [62], who proposed a conditional GAN-based method to generate retro-images from ancient text descriptions of geographical landscapes. In subsequent works [63], [64], they enhanced text encoding by using a doc2vec encoder [65] to extract different levels of text information, such as object types, attributes, and spatial relationships.

However, the generated images suffered from low resolution and insufficient detail, limiting their applicability. To address these issues, Zhao *et al.* [66] proposed StrucGAN, which generates high-resolution images through a multi-stage process. StrucGAN incorporates an unsupervised segmentation module within the discriminator to extract structural information from images, ensuring the synthesis of structurally coherent outputs. BTD-sGAN [67] introduced an innovative approach by replacing traditional Gaussian noise with Perlin noise and using segmentation masks and textual descriptions as conditional inputs to improve the quality of generated images.

Moving beyond GAN-based approaches, Xu *et al.* [7] developed Txt2Img-MHN, which employs a modern Hopfield network [68] to generate visual embeddings in an autoregressive manner. Their method leverages Vector Quantized Variational AutoEncoder (VQVAE) [69] and Vector Quantized Generative Adversarial Network (VQGAN) [28] to discretize image embeddings. Additionally, Txt2Img-MHN implements coarseto-fine hierarchical prototype learning for text and image embeddings via Hopfield Lookup, extracting representative prototypes from text-image embeddings.

Recent advancements have explored diffusion-based models for remote sensing text2image generation. Building on the Stable Diffusion model, DiffusionSat [70] introduced a 3D ControlNet to extend the model's capability for more conditional generation tasks. Similarly, CRS-Diff [71] also focus on controllable image generation. RSDiff [72] adopts a twostage text2image diffusion framework inspired by Imagen [73], where an initial low-resolution diffusion model generates preliminary images from textual inputs, followed by a superresolution model that refines the images to achieve higher levels of detail.

Despite the progress achieved by these models, significant challenges remain. Current approaches struggle to fully capture the complex and structured geographic features characteristic of global-scale remote sensing scenes, primarily due to the limited availability of diverse training datasets. This constraint limits their ability to generalize as foundation models for various text-driven generative tasks, such as unbounded scene construction and image editing.

III. GLOBAL-SCALE IMAGE-TEXT DATASET

The Git-10M dataset is a global-scale remote sensing imagetext pair dataset, consisting of 10 million image-text pairs with geographical locations and resolution information. This section will detail the construction process of the dataset and conduct a systematic analysis.

A. Image Collection and Preprocessing

As shown in Fig. 2, the images in the Git-10M dataset are sourced from multiple publicly available datasets and manually collected global remote sensing imagery from Google Earth. Public datasets, including Million-AID [74], GeoPile [75], SSL4EO-S12 [76], SkyScript [77], DIOR [78], and RSICB [79], provide high-quality remote sensing images. These datasets primarily focus on scene classification tasks. During the collection process, we retained the scene category

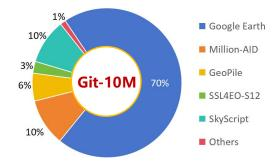


Fig. 2. The diverse image composition of the Git-10M dataset. Most images were collected from Google Earth, allowing public sharing and redistribution.

labels for each image to enable more precise semantic descriptions during the subsequent text annotation phase. These diverse data sources significantly enhance the richness of the Git-10M dataset.

To expand the dataset's scale and geographic coverage, we further collected remote sensing images with various resolutions and scene types from Google Earth. This collection process comprised two key steps: 1) randomly selecting regions worldwide to ensure broad sample distribution, and 2) manually selecting specific areas to ensure comprehensive coverage of typical geographic features such as urban areas, forests, mountains, and deserts. Throughout this process, we preserved metadata for each image, including geographic location and resolution, which provided essential support for subsequent analysis and text annotation.

After completing the image collection, we conducted stringent filtering and processing. First, duplicate or redundant ocean scenes were removed through manual screening to maintain diversity in geographic distribution. Additionally, a subset of images exhibited issues with visual quality, such as noise and artifact, which could negatively impact the training of image generation models. To address this, an image enhancement model was trained on a private highquality remote sensing dataset and applied to all collected images, significantly improving the overall image quality of the dataset.

Through the above multi-stage collection and processing workflow, Git-10M not only achieves a breakthrough in scale, but also shows remarkable improvements in quality, diversity, and geographical coverage.

B. Text Annotation

Given the scale of over 10 million images, manual annotation of textual descriptions was infeasible. To address this challenge, we designed a automated annotation pipeline capable of efficiently generating high-quality text descriptions that accurately reflect image content. This pipeline leverages the GPT-40 [80] API from OpenAI, combined with prompt optimization and annotation review strategies, to ensure both efficiency and accuracy.

For images with metadata such as geographic location, resolution, or scene category labels, these attributes were incorporated as additional context in the prompts provided to the GPT-40 model, significantly improving the relevance




Fig. 3. The diverse geospatial distribution of the Git-10M dataset, spans multiple continents and geographical regions, covering various typical scenes such as urban areas, forests, mountains, and deserts.

of the generated text. For example, when processing an image labeled as an airport scene, the scene information "airport" was included in the prompt to guide the model toward generating a more semantically accurate description. To enhance the quality of text generation, the input prompts for GPT-40 underwent multiple iterative refinements. Compared to simple straightforward instructions like "Describe the image content," we developed more sophisticated prompts emphasizing semantic details such as scene context and geographic features.

To ensure the reliability of the large-scale annotation, we established a review mechanism combining automated auditing and manual sampling inspections. The automated auditing process addressed potential issues arising from GPT-40 timeout responses or network errors, which could result in incorrect textual outputs due to unsuccessful image uploads. Additionally, periodic manual sampling was conducted to evaluate the accuracy of the generated text. Errors identified during the review process were fed back into the annotation pipeline, prompting prompt design refinements and reprocessing of erroneous samples.

This automated annotation pipeline successfully generated high-quality, semantically rich, and contextually accurate text descriptions for every image in the dataset. This provided critical support for the construction of Git-10M as a robust, high-quality resource for the remote sensing community.

C. Dataset Analysis

To comprehensively evaluate the quality and diversity of the Git-10M dataset, we conducted a systematic analysis of both the image and corresponding textual annotations from multiple dimensions. The analysis includes the following aspects:

 Geographical Coverage: We performed a statistical analysis of the geographical distribution of images in the Git-10M dataset. As shown in Fig. 3, Git-10M spans

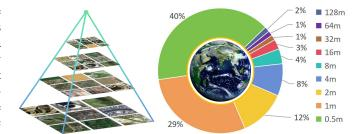


Fig. 4. The distribution of images with varying resolutions in the Git-10M dataset. The dataset encompasses images ranging from high resolution (e.g., 0.5m/pixel) to low resolution (e.g., 128m/pixel).

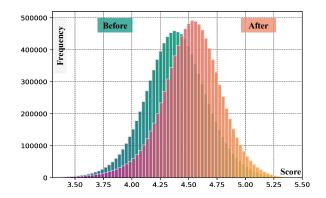


Fig. 5. The quality score of images before and after enhancement processing. The results demonstrate a significant improvement after enhancement.

multiple continents and geographical regions, covering various typical scenes such as urban areas, forests, mountains, deserts, and more. The wide geographical coverage ensures that the dataset can support the generation of real-world remote sensing images across different regions, natural features, and diverse scenes.

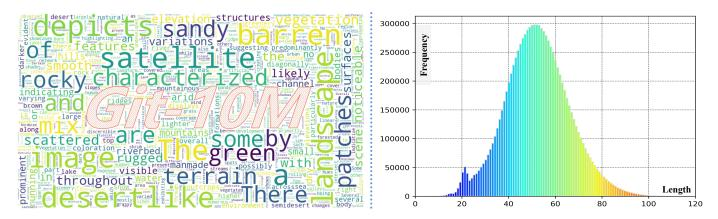


Fig. 6. Left: the word cloud of the texts in the Git-10M dataset. Right: the distribution of text lengths in the Git-10M dataset shows that each textual description averages approximately 52 words, with the entire dataset comprising over 10.5 million text samples and more than 5.5 billion words.

- 2) Resolution Distribution: Fig. 4 illustrates the distribution of images with varying resolutions in the Git-10M dataset. The dataset encompasses images ranging from high resolution (e.g., 0.5m/pixel) to low resolution (e.g., 128m/pixel). High-resolution images capture detailed features, making them suitable for tasks that require fine-grained information. On the other hand, low-resolution images provide a broader coverage of larger areas. The multi-resolution nature of the Git-10M dataset offers essential support for training models that can generate images at specific scales.
- 3) Image Evaluation: To assess the effectiveness of our image enhancement model, we employed a widely used aesthetic model¹ to evaluate the quality of images before and after image enhancement processing. As shown in Fig. 5, the results demonstrate a significant image quality improvement after enhancement. High-quality images enhance the dataset's visual appeal and provide reliable training data for the generative models.
- 4) Text Analysis: We conducted a word cloud analysis on the texts in the Git-10M dataset, with the results presented in Fig. 6. The word cloud highlights the richness and diversity of the textual descriptions, indicating the comprehensive range of concepts and objects covered. Besides, we also examined the distribution of text lengths (see Fig. 6). Each image is associated with a text of approximately 52 words on average, totaling more than 10.5 million text samples and over 5.5 billion words across the entire dataset.

In summary, the Git-10M dataset exhibits significant advantages in terms of geographical diversity, resolution distribution, image quality, and the richness of textual descriptions. These characteristics make it an invaluable resource for advancing remote sensing image generation research.

IV. TEXT2EARTH FOUNDATION MODEL

Building on the proposed Git-10M dataset, we developed Text2Earth, a 1.3 billion parameter generative foundation model tailored for large-scale remote sensing text2image generation. This section details the model structure and a dynamic condition adaptation strategy for training and inference.

A. Structure of Text2Earth Model

The design of an efficient and powerful foundation model is critical to addressing the demands of global-scale remote sensing image generation. Among various generative architectures, diffusion models stand out for their exceptional capability to model complex data distributions. Leveraging this, we propose Text2Earth, a diffusion-based generative foundation model. As illustrated in Fig. 7, the structure of Text2Earth is built upon three core components: image compression encoding, conditional embedding mechanism, and diffusion modelling. The Variational Autoencoder (VAE) is employed for efficient image compression and reconstruction. A U-Net with a cross-attention mechanism is used for multi-step denoising. OpenCLIP ViT-H text encoder [19] converts text into highdimensional semantic embeddings. A resolution embedding module aims to encode image resolution as an implicit embedding. The text embeddings and resolution embedding will be incorporated into each denoising step of the diffusion process.

Our Text2Earth can generate entirely new remote sensing images consistent with the provided text and resolution or perform local editing on existing images while preserving the original structure. Users can input a white mask to specify the image region for generating visual content, which can either encompass the entire image or focus on a specific localized area.

1) **Image Compression Encoding:** The VAE is employed to compress high-resolution remote sensing image pixels into a compact implicit space while preserving perceptual consistency between the implicit and pixel spaces [18]. This significantly enhances computational efficiency for the subsequent diffusion modelling, which is crucial for unbounded and large-scale remote sensing image generation.

Given an input image $x \in \mathbb{R}^{H \times W \times C}$, the encoder \mathcal{E} compresses it into an implicit representation $z \in \mathbb{R}^{h \times w \times c}$, where h, w < H, W, thus reducing the dimensionality of the implicit space compared to the original image pixel space.

¹https://github.com/christophschuhmann/improved-aesthetic-predictor

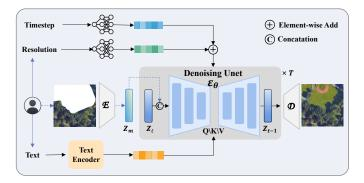


Fig. 7. The structure of the Text2Earth model equipped with 1.3 billion parameters. Text2Earth can generate entirely new images consistent with the provided text or perform local editing on existing images while preserving the original structure. Users can input a white mask to specify the image region for generating visual content, which can either encompass the entire image or focus on a specific localized area.

The compression encoder involves multi-scale feature extraction with progressive downsampling, ensuring a compact yet information-rich implicit representation. The decoder \mathcal{D} subsequently reconstructs the image \hat{x} from the implicit representation z as follows:

$$\hat{x} = \mathcal{D}(z)$$
, where $\hat{x} \approx x$.

2) **Diffusion Modeling:** The diffusion modeling is at the heart of Text2Earth, enabling high-quality and diverse image generation. The forward diffusion process gradually corrupts the implicit representation z_0 by adding Gaussian noise at the timestep *t*:

$$z_t = \sqrt{\bar{\alpha}_t} z_0 + \sqrt{1 - \bar{\alpha}_t} \epsilon$$

where $\epsilon \sim \mathcal{N}(0, 1)$ represents Gaussian noise, and $\bar{\alpha}_t$ is the cumulative scaling factor, which is defined as the product of individual scaling factors α_i up to timestep *t*. Mathematically, it is defined as:

$$\bar{\alpha}_t = \prod_{i=1}^t \alpha_i.$$

The reverse diffusion process aims to denoise the implicit representation z_t and reconstruct z_0 . The U-Net denoising network ϵ_{θ} is trained to predict the noise component ϵ using the following loss function:

$$\min_{\theta} \mathcal{L}_{\text{LDM}} = \mathbb{E}_{z_0, \epsilon \sim \mathcal{N}(0, 1), t} \left[\| \epsilon - \epsilon_{\theta}(z_t, t, \tau, \rho) \|^2 \right],$$

where τ represents the semantic embedding derived from text, and ρ denotes the resolution embedding. The well-trained diffusion models generate samples by progressive denoising from Gaussian noise.

By performing diffusion modeling in the VAE's compressed feature space, Text2Earth achieves a substantial reduction in computational requirements while preserving image fidelity. This makes Text2Earth suitable for large-scale and unbounded remote sensing image generation.

3) **Conditional Embedding Mechanism:** The conditional embedding mechanism in Text2Earth integrates textual semantics and resolution control at each step of the reverse diffusion process. This will guide noise prediction and ensures that the

generated image aligns with both the textual description and the specified resolution, achieving precise and customizable image generation.

Text2Earth utilizes the OpenCLIP ViT-H text encoder \mathcal{T} [19] to transform the input text I_t to a high-dimensional semantic embedding τ :

$$\tau = \mathcal{T}(I_t), \quad \tau \in \mathbb{R}^{L \times d}.$$

where L is the token length and of d is the embedding dimension. To effectively incorporate semantic information to guide visual content generation, Text2Earth employs a crossattention mechanism, injecting the text embedding τ into the intermediate layers of the denoising U-Net. The cross-attention mechanism is defined as:

Attention(Q, K, V) = Softmax
$$\left(\frac{QK^{\top}}{\sqrt{d_k}}\right) V$$

where Q is derived from the noisy implicit representation z_t , and K and V come from the text embedding τ . The scaling factor d_k ensures numerical stability. This mechanism enables the model to dynamically focus on critical semantic features in the text, ensuring the generated image is semantically faithful to the textual description.

To address the limitations of previous models in resolution control, Text2Earth introduces a resolution guidance mechanism that allows for flexible control over image resolution. Specifically, resolution information I_s is encoded into the implicit space using a projection layer, producing a resolution embedding ρ . ρ is then combined with the timestep embedding $g_{\theta}(t)$ as follows:

$$c_{st} = \rho + g_{\theta}(t) = f_{\theta}(I_s) + g_{\theta}(t)$$

This embedding is then input to the U-Net, which adjusts the generated image resolution at each diffusion step.

Furthermore, to extend the capabilities of Text2Earth to textdriven image editing tasks, a conditional masked image encoding mechanism is introduced. Specifically, given an inputmasked image $x_m \in \mathbb{R}^{H \times W \times C}$, the VAE encoder \mathcal{E} generates the implicit representation $z_m \in \mathbb{R}^{h \times w \times c_m}$. The z_m is then concatenated with the implicit variable $z_t \in \mathbb{R}^{h \times w \times c}$ obtained from the diffusion process along the channel dimension to form a joint conditional representation:

$$z_{\text{cond}} = [z_m, z_t] \in \mathbb{R}^{h \times w \times (c + c_m)}$$

The z_{cond} is then passed into the denoising U-Net for noise prediction. This mechanism enables Text2Earth to not only generate entirely new remote sensing images consistent with the provided text and resolution but also perform local editing on existing images while preserving the original structure. For example, when certain regions of an image are masked, the model can generate coherent and natural restorations or modifications consistent with the input textual instructions. This capability broadens its applicability to scenarios requiring fine-grained image editing.

Algorithm 1 Training with Dynamic Conditioning		
1: repeat		
2: $\mathbf{x}_0 \sim q(\mathbf{x}_0)$ (Sample an image from the data distribution)		
3: $\mathbf{z}_0 = \mathcal{E}(\mathbf{x}_0)$ (VAE encoding)		
4: $t \sim \text{Uniform}(\{1, \dots, T\})$ (Random time step)		
5: $\boldsymbol{\epsilon} \sim \mathcal{N}(0, \mathbf{I})$ (Sample Gaussian noise)		
6: $c_{\text{text}} \sim \text{Bernoulli}(p_1)$ (Randomly drop text: 0 or 1)		
7: $c_{\text{res}} \sim \text{Bernoulli}(p_2)$ (Randomly drop resolution: 0 or 1)		
8: $I_t \leftarrow$ the corresponding text of \mathbf{x}_0		
9: $I_s \leftarrow$ the corresponding resolution of \mathbf{x}_0		
10: if $c_{\text{text}} == 1$ then		
11: $\tau \leftarrow \tau_{\emptyset}$ (unknown text embedding)		
12: else		
13: $\tau \leftarrow \mathcal{T}(I_t)$ (text embedding)		
14: end if		
15: if $c_{\text{res}} == 0$ then		
16: $\rho \leftarrow \rho_{\emptyset}$ (unknown resolution embedding)		
17: else		
18: $\rho \leftarrow f_{\theta}(I_s)$ (resolution embedding)		
19: end if		
20: Take gradient descent step on		
$\nabla_{\theta} \left\ \boldsymbol{\epsilon} - \boldsymbol{\epsilon}_{\theta} (\sqrt{\bar{\alpha}_{t}} \mathbf{z}_{0} + \sqrt{1 - \bar{\alpha}_{t}} \boldsymbol{\epsilon}, t, \tau, \rho) \right\ ^{2}$		
21: until converged		

B. Dynamic Condition Adaptation Strategy

To enhance the robustness and adaptability of the Text2Earth model, we propose a Dynamic Condition Adaptation (DCA) strategy. This strategy enables consistent and high-quality image generation. Besides, it can improve the model's adaptability when conditional inputs, such as text or resolution, are missing. The DCA approach involves two key phases: training with dynamic conditioning and sampling with scalable condition guidance.

1) **Training with Dynamic Conditioning:** During training, text and resolution conditions are randomly dropped with predefined probabilities. This strategy encourages the model to learn denoising dynamics and feature representations that are robust to incomplete or missing conditions, simulating real-world scenarios where inputs might be absent or unreliable. The training procedure incorporates both conditional and unconditional learning. When text and resolution conditions are present, the model learns to generate images that align closely with these inputs. When both conditions are dropped, the model learns to generate images based purely on noise, akin to traditional unconditional generation. This dynamic conditioning process ensures that Text2Earth can handle a wide range of input scenarios, enhancing its flexibility and robustness. The training steps are detailed in Algorithm 1.

2) Sampling with Scalable Condition Guidance: During sampling, the DCA strategy leverages a mixture of conditional input and a null condition to refine the image generation process. This combination guides the denoising process to align generated images closely with the desired conditions while maintaining diversity and quality. Inspired by the classifier-free guidance technique [81], the Text2Earth model predicts two versions of the noise at each denoising step: one conditioned on the input and one without conditioning. The final predicted noise ϵ_g is computed as a weighted combination of these two predictions:

$$\epsilon_{\rm g} = (1+\omega)\epsilon_{\theta}(z_t, t, \tau, \rho) - \omega\epsilon_{\theta}(z_t, t, \tau_{\varnothing}, \rho_{\varnothing})$$

Algorithm 2 Sampling with Scalable Condition Guidance

1:	$\mathbf{x}_T \sim \mathcal{N}(0, \mathbf{I})$ (Start with Gaussian noise)
2:	$I_t \leftarrow$ the input text
3:	$I_s \leftarrow$ the input resolution
4:	$\tau \leftarrow \mathcal{T}(I_t)$ (text embedding)
5:	$\rho \leftarrow f_{\theta}(I_s)$ (resolution embedding)
6:	for $t = T,, 1$ do
7:	$\mathbf{z} \sim \mathcal{N}(0, \mathbf{I})$ if $t > 1$, else $\mathbf{z} = 0$
8:	$\boldsymbol{\epsilon}_{\mathrm{g}} = (1+\omega)\boldsymbol{\epsilon}_{\theta}(\boldsymbol{z}_{t},t,\tau,\rho) - \omega\boldsymbol{\epsilon}_{\theta}(\boldsymbol{z}_{t},t,\tau_{\varnothing},\rho_{\varnothing})$
9:	$\mathbf{z}_{t-1} = \frac{1}{\sqrt{\alpha_t}} \left(\mathbf{z}_t - \frac{1-\alpha_t}{\sqrt{1-\alpha_t}} \boldsymbol{\epsilon}_{\theta}(\mathbf{z}_t, t, \tau) \right) + \sigma_t \mathbf{z}$
10:	end for
11:	$\mathbf{x}_0 \leftarrow \mathcal{D}(\mathbf{z}_0)$ (VAE decoding)
12:	return \mathbf{x}_0 (Final generated image)

where ω is a guidance scale factor that controls the model's reliance on the provided conditions. The sampling process is formalized in Algorithm 2.

In summary, the DCA strategy equips Text2Earth with the ability to handle various input scenarios effectively, such as incomplete input conditions. Besides, this strategy facilitates the model to generate images that closely align with the input conditions while maintaining diversity and quality.

V. EXPERIMENT

A. Dataset

1) Git-10M Dataset: The Git-10M dataset comprises 10 million global remote sensing image-text pairs, spanning diverse geographical locations and environmental conditions. This extensive dataset offers a robust foundation for training models capable of generating high-quality, diverse remote sensing imagery.

2) *RSICD Dataset:* RSICD dataset is a widely used benchmark dataset for remote sensing text2image generation. It contains 10,921 remote sensing images and corresponding text annotations. The dataset contains 30 types of common ground scenes, and the spatial resolution of images is not unique. This dataset was employed to evaluate our model's adaptation to the small specific scene dataset.

To further explore the model's capacity for multimodal image generation, we synthesized a multimodal dataset based on the RSICD dataset. RGB images in RSICD were transformed into various modalities as follows:

- Panchromatic (PAN) Images: Converted from original RGB images using grayscale transformation to simulate monochromatic imagery.
- Near-Infrared (NIR) Images: Generated using pretrained models to simulate spectral information beyond the visible spectrum.
- Synthetic Aperture Radar (SAR) Images: Produced using a pretrained model based on the Pix2Pix framework, providing radar-like image representations.
- Low-Resolution Images: Obtained by downsampling RGB images, simulating scenarios with constrained spatial resolutions.
- Foggy Images: Synthesized by adding fog to the original image using a classic fog simulation algorithm.

B. Implementation Details

Distributed training was conducted on a machine equipped with 8 NVIDIA A100 GPUs to manage the computational demands of training large-scale generative models. The training setup utilized the AdamW optimizer with a learning rate of 0.0001, and a batch size of 1024 was chosen to maximize hardware utilization and ensure efficient gradient updates. The generated image size is set to 256×256 pixels.

A progressive training strategy was used to improve the model's ability to generate diverse and high-quality remote sensing images. The model was initially trained on the complete Git-10M dataset, leveraging its extensive diversity to capture a wide range of spatial and spectral geographic features. The model was subsequently fine-tuned on a high-quality subset of the dataset, comprising samples with a score greater than 4.8 in Fig. 5. This refinement phase improved the fidelity and detail of the generated images. This two-stage approach allowed the model to learn from a broad dataset and refine its generation capabilities on a higher-quality sub-set.

We developed two specialized versions of the Text2Earth model to address distinct remote sensing tasks. Text2Earth_t was optimized for generating remote sensing images from text and resolution. Text2Earth_e was tailored for image editing tasks. This flexibility allows Text2Earth to cater to a wide range of practical remote sensing applications.

C. Evaluation Metrics

The Fréchet Inception Distance (FID) metric is widely used to evaluate generative models by measuring the perceptual similarity between generated and real images. It compares the distributions of features extracted from both sets in a shared feature space. A lower FID score indicates better quality and diversity of the generated images. The FID score is computed as follows:

FID =
$$\|\mu_r - \mu_g\|_2^2 + \text{Tr}(\Sigma_r + \Sigma_g - 2(\Sigma_r \Sigma_g)^{1/2})$$

where μ_r and Σ_r denote the mean and covariance of features extracted from the real image distribution. μ_g and Σ_g are the mean and covariance of features extracted from the generated image distribution, respectively. Tr denotes the trace of a matrix. The features for FID calculation are extracted from a pre-trained Inception-v3 network [82], ensuring a perceptually relevant image representation.

Following previous studies [7], [71], we also employ the Zero-Shot classification Overall Accuracy (Cls-OA) metric to evaluate the semantic alignment between generated images and their textual descriptions. A classification model (e.g., ResNet-18) is trained on generated images using text descriptions from the test set. This model is then used for zero-shot classification on the real test set without prior exposure to them during training. The OA metric thus measures the semantic coherence and relevance of the generated images to the textual prompts.

D. Zero-Shot Text2Image Generation

Different from previous methods that are limited to generating images for specific scenes, Text2Earth is trained on

TABLE II Comparisons between our Text2Earth model and previous text2image methods on the RSICD dataset.

Method	FID Score \downarrow	Zero-Shot Cls-OA ↑
Attn-GAN [35]	95.81	32.56%
DAE-GAN [83]	93.15	29.74%
DF-GAN [27]	109.41	51.99%
Lafite [29]	74.11	49.37%
DALL-E [41]	191.93	28.59%
Txt2Img-MHN _{vqvae} [7]	175.36	41.46%
Txt2Img-MHN _{vqgan} [7]	102.44	65.72%
RSDiff [72]	66.49	_
CRS-Diff [71]	50.72	69.31%
Text2Earth (Ours)	24.49	90.26%

our large-scale dataset, endowing it with robust capabilities for zero-shot text2image generation across a wide range of geographical and environmental features. It can generate specific image content based on user-free text input, without scene-specific fine-tuning or retraining. As shown in Fig. 8, Text2Earth can generate a variety of scenes, including diverse geographical features such as mountains, rivers, urban areas, forests, and farmland. Additionally, Text2Earth is capable of generating remote sensing images at various resolutions based on user specifications. For example, as shown in Fig. 9, it can generate high-resolution images of urban landscapes with detailed buildings or low-resolution images depicting expansive forest covers. This versatility demonstrates the model's ability to adapt to varying input conditions and user requirements.

Text2Earth also demonstrates remarkable robustness in generating realistic images, even in cases where key input conditions—such as text or resolution—are missing. For instance, the model can generate forest images at various scales when provided with text like "There is a dense forest" without a specified resolution. Similarly, when only the resolution is provided without specific textual descriptions, the model can still generate resolution-specific images with diverse scenes such as a forest or an urban area. This ability highlights the model's robustness in handling incomplete or missing input data, making it adaptable for real-world applications where input conditions may be partial. This ability benefits from our proposed dynamic condition adaptation strategy described in Section IV-B.

The power of Text2Earth lies in its rich potential knowledge and general image generation capabilities learned from extensive training data, enabling it to adapt to new datasets through fine-tuning quickly. To further validate the robustness of Text2Earth as a foundation model, we fine-tuned it using the Low-Rank Adaptation (LoRA) technique [84] on the widely used remote sensing text2image benchmark dataset RSICD [16]. facilitates efficient transfer learning by introducing a small number of learnable low-rank matrices while keeping the original model parameters fixed. As shown in Table II, Text2Earth significantly outperforms previous methods on the RSICD dataset, achieving a remarkable improvement of

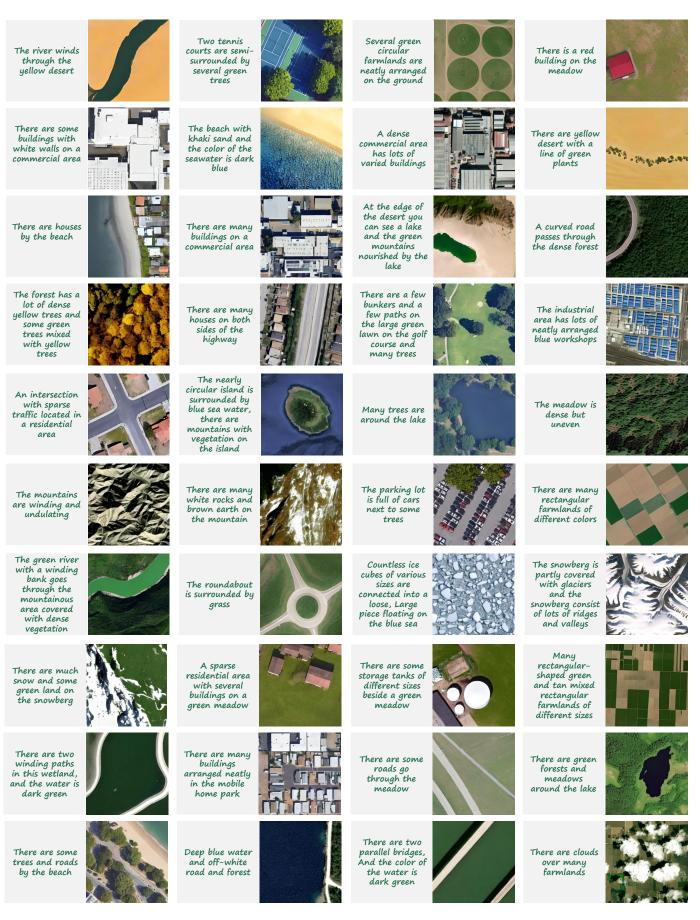


Fig. 8. Our Text2Earth demonstrates robust capabilities for zero-shot text2image generation across diverse geographical features based on user-free text input. It can generate a variety of scenes, including diverse geographical features such as mountain ranges, rivers, urban areas, forests, and farmland.



Fig. 9. Text2Earth can produce remote sensing images with different resolutions based on user specifications, from detailed close-ups to wide-area coverage.

+26.23 in FID and +20.95% in Zero-Shot Classification OA. These improvements demonstrate the robustness of Text2Earth as a foundation model, which can effectively transfer its learned general knowledge to specific tasks through LoRA fine-tuning.

Additionally, we present evaluation results of our Text2Earth on the RSICD dataset under different guidance scale factors ω during inference, as shown in Table III and Fig. 10. When ω is set to 3.0, the model achieves a favourable trade-off between FID and Zero-shot Cls-OA, further highlighting its flexibility in balancing image quality and semantic alignment.

E. Remote Sensing Image Editing

In addition to text2image generation, Text2Earth exhibits exceptional versatility in remote sensing image editing, enabling modifications to image content such as replacing or removing geographic features. These capabilities are valuable across a range of practical applications, as demonstrated in the examples shown in Fig. 11. For instance, in the cloud removal example presented in Fig. 11, Text2Earth is given an input image with cloud-covered regions and a corresponding mask. Text2Earth can understand the semantic structure of the image and successfully reconstruct the cloud-covered areas, ensuring natural scene continuity. This ability to effectively

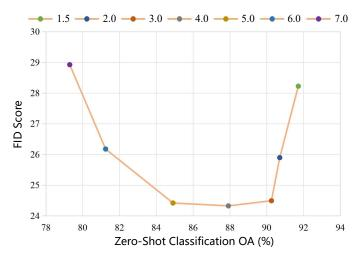


Fig. 10. Evaluation results of our Text2Earth on the RSICD dataset under different guidance scale factors ω (i.e., 1.5, 2.0, 3.0, 4.0, 5.0, 6.0, 7.0).

restore occluded regions while maintaining realistic transitions illustrates Text2Earth's strength in image editing tasks.

Moreover, Text2Earth can perform targeted scene modifications based on user-provided text. For example, when given textual prompts alongside region-specific masks, the model can execute complex editing tasks, such as: replacing a lake

Image
<td

Fig. 11. Some examples in remote sensing image editing. Text2Earth exhibits exceptional versatility in remote sensing image editing, enabling modifications to image content such as removing clouds, and replacing or adding geographic features.

TABLE III Evaluation results of our Text2Earth on the RSICD dataset under different guidance scale factors.

Guidance Scale	FID Score ↓	Zero-Shot Classification OA \uparrow
$\omega = 1.5$	28.22	91.72%
$\omega = 2.0$	25.89	90.71%
$\omega = 3.0$	24.49	90.26%
$\omega = 4.0$	24.32	87.92%
$\omega = 5.0$	24.42	84.91%
$\omega = 6.0$	26.17	81.25%
$\omega = 7.0$	28.92	79.30%

with grassland, changing the colour of houses from red to blue, placing an oil tank on a meadow, planting trees near the beach, constructing a road through a forest, and replacing a house with a lake.

Importantly, Text2Earth ensures that these modifications are seamlessly integrated with the surrounding areas, maintaining continuity and coherence. This makes it an ideal tool for customized remote sensing image editing, catering to diverse application needs such as urban planning and landscape management.

F. Unbounded Remote Sensing Scene Construction

One of the most innovative applications of Text2Earth is its ability to construct unbounded remote sensing scenes with consistent resolution through iterative outpainting. Using our Text2Earth, users can seamlessly and infinitely generate remote sensing images on a canvas, effectively overcoming the fixed-size limitations of traditional generative models.

The unbounded expansion begins with a base image generated from a user's textual prompt. Users can iteratively provide new textual instructions to guide the content of subsequent image extensions. Text2Earth generates new image segments at the boundaries, ensuring smooth transitions and overall coherence across the expanded scene. We provide two examples in Figure 12. In the first example, we construct a large-scale coverage of the river area, with 3500×1100 pixels, where the river is extended unbounded with some vegetation on both sides. In the second example, we construct a creative large image with seamless transitions between multiple scenes. From the farmland area on the left to the forest, then to the wetland with lakes, then to the desert, followed by some vegetation, and finally transitioning to a blue ocean.

Text2Earth's resolution controllability is the key to maintaining visual coherence across the generated scene during the outpainting process. Using the same resolution at each step, our Text2Earth ensures that different regions of the expanded scene maintain consistent spatial detail. Without such resolution control, varying image resolution across different areas could result in a disjointed or unnatural appearance, undermining the overall coherence of the large scene.

By generating unbounded scenes with consistent resolution, Text2Earth is valuable for applications requiring the visualization of extensive geographic areas. It will support the creative exploration of spatial planning scenarios, pushing beyond the constraints of traditional workflows.

G. Cross-Modal Image Generation

As a powerful generative foundation model, Text2Earth has acquired extensive knowledge and universal image generation capabilities from large-scale remote sensing data. These capabilities not only enable superior performance in text2image generation tasks but also allow for efficient transfer to diverse cross-modal image generation tasks through techniques like

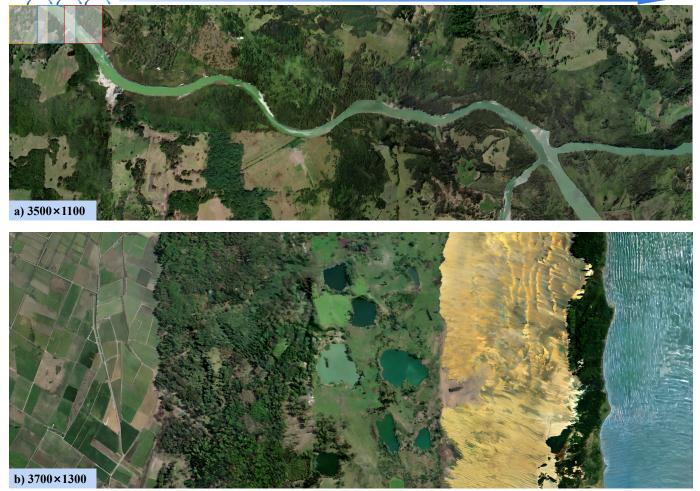


Fig. 12. Unbounded remote sensing scenes through iterative outpainting. Users can seamlessly and infinitely expand remote sensing images on a canvas, effectively overcoming the fixed-size limitations of traditional generative models.

parameter-efficient fine-tuning. In this section, we explore Text2Earth's potential in two key categories of cross-modal image generation tasks.

1) Text-Driven Multi-Modal Image Generation: Text2Earth has gained a profound understanding of image semantics and structural information. It can be used to generate multi-modal remote sensing images, including RGB, SAR, NIR, and PAN images. To achieve this, we employed the LoRA technique [84], which introduces a small number of learnable low-rank parameters into the model's attention layers while keeping the pre-trained parameters frozen. This approach offers substantial computational efficiency, making it ideal for resource-constrained environments.

We fine-tuned Text2Earth using LoRA on the RSICD dataset to facilitate text-driven multi-modal image generation tasks, such as Text2SAR, Text2NIR, and Text2PAN. The results are illustrated in Fig. 13, with quantitative evaluations presented in Table IV. The experiments demonstrate that Text2Earth can generate multi-modal images with high quality and semantic consistency. For instance, in the generated NIR images, green vegetation areas exhibit high pixel values, aligning with the physical imaging principles of NIR, where green

TABLE IV Text-Driven Multi-Modal Image Generation. LoRA is used to fine-tune our Text2Earth on the multi-modal image data.

Multi-Modal Generation	FID Score ↓	Zero-Shot Cls-OA ↑
Text2RGB	24.49	90.26%
Text2PAN	4.39	88.46%
Text2SAR	68.83	34.42%
Text2NIR	2.05	82.08%

vegetation reflects strongly in the near-infrared spectrum. These results underscore Text2Earth's ability to effectively transfer its general knowledge to multi-modal remote sensing image generation tasks.

2) *Image-to-Image Translation:* In addition to text-driven multi-modal generation, Text2Earth also exhibits potential in image-to-image translation tasks, containing cross-modal translation and image enhancement, such as PAN to RGB (PAN2RGB), NIR to RGB (NIR2RGB), PAN to NIR (PAN2NIR), super-resolution, and image dehazing. To implement these tasks, we froze the parameters of the Text2Earth




Fig. 13. Text-Driven Multi-Modal Image Generation. Text2Earth can generate high-quality images. For instance, in the generated NIR images, vegetation areas exhibit high pixel values, aligning with the physical imaging principles of NIR, where green vegetation reflects strongly in the near-infrared spectrum.

model and incorporated a trainable module inspired by ControlNet [60] to encode the conditional input modality. The target modality is generated while preserving Text2Earth's inherent image generation process.

We conducted image-to-image translation experiments using the RSICD dataset, covering tasks like PAN2RGB, NIR2RGB, and PAN2SAR. The results, as shown in Fig. 14, demonstrate that Text2Earth effectively translates between different modalities with high fidelity. For example, in the NIR2RGB translation, the generated RGB images faithfully represent vegetation cover areas corresponding to high-intensity regions in the NIR images, adhering to the physical properties of NIR imaging. In the super-resolution task, the model exhibits remarkable detail recovery capabilities, effectively performing large-scale image super-resolution. Additionally, for the image dehazing, the model can effectively remove fog to enhance image quality. These results further validate Text2Earth's ability to capture and transfer semantic features across different modalities, producing cross-modal images with high quality and consistency.

In summary, the experimental results above demonstrate Text2Earth's outstanding performance in both multi-modal and cross-modal remote sensing image generation tasks. Its adaptability and extensibility as a generative foundation model make it a promising tool for a wide range of applications, including remote sensing image generation, image enhancement, and multimodal data analysis.

VI. DISCUSSION AND FUTURE WORK

In this paper, we proposed a global-scale remote sensing image generation dataset and a generative foundation model based on diffusion models, Text2Earth. Through extensive experiments, we demonstrated the remarkable performance of Text2Earth across various remote sensing image generation tasks, including zero-shot image generation, image editing, unbounded scene construction, text-driven multimodal image generation, and cross-modal image generation. These achievements not only demonstrate the potential of Text2Earth in generative tasks but also open new avenues for research in the field of remote sensing image generation. Future research could focus on the following aspects.

Exploring Broader Applications of Text2Earth. The advantage of Text2Earth lies in the latent knowledge it has learned from large-scale remote sensing data, especially its deep understanding of image semantics and structural information. This capability makes it well-suited not only for image generation tasks but also for promising applications such as image enhancement, object detection, and change detection. Future work could investigate how to adapt and extend Text2Earth for these domains, thereby broadening its utility in remote sensing.

Developing Autoregressive Foundation Models. Autoregressive generative models, such as DALL-E [41] and VAR [47] models, have shown exceptional scalability and performance in image generation, particularly under the scaling laws of large datasets. Future research could explore training autoregressive remote sensing generative foundation models with

15




Fig. 14. Image-to-image translation, containing cross-modal translation and image enhancement, such as PAN to RGB (PAN2RGB), NIR to RGB (NIR2RGB), and PAN to SAR (PAN2SAR), low-resolution-to-high-resolution (LR2HR), and image defogging.

even greater representational capacity using our proposed Git-10M dataset. These models might offer advantages in terms of scalability, performance, and the ability to capture complex spatial-temporal dependencies in remote sensing data.

Building Large and Diverse Multimodal Paired Datasets. The scale and diversity of datasets are critical drivers of advancements in generative models. While our current dataset focuses on the pairing of visible-spectrum images with text, remote sensing data contains other crucial modalities, such as SAR, NIR, and hyperspectral images. These modalities have unique physical characteristics and diverse application scenarios. Future efforts could aim to construct large-scale remote sensing datasets encompassing a broader range of paired modalities. Such datasets would not only facilitate in-depth research into cross-modal generation tasks but also advance multimodal learning in the remote sensing field.

VII. CONCLUSION

Previous remote sensing text2image generation research faces challenges in terms of dataset size and model capabilities. To this end, we present Git-10M, a global-scale remote sensing image-text pair dataset, covering diverse geographic regions globally and including rich resolution and geospatial metadata. Based on this dataset, we developed the Text2Earth foundation model, which overcomes the limitations of previous methods in terms of global-scale, multi-resolution controllable, and unbounded text2image generation. The experiments demonstrate that Text2Earth not only excels in zero-shot text2image generation but also demonstrates robust generalization and flexibility across multiple tasks such as image editing, and cross-modal translation. On the previous benchmark dataset, Text2Earth surpasses the previous models

with a significant improvement of +26.23 FID and +20.95% Zero-shot Cls-OA metric. As a generative foundation model, Text2Earth has the potential to advance a broader range of remote sensing image generation and processing tasks.

References

- X. Li, C. Wen, Y. Hu, Z. Yuan, and X. X. Zhu, "Vision-language models in remote sensing: Current progress and future trends," *IEEE Geoscience* and Remote Sensing Magazine, 2024.
- [2] F. Zhan, Y. Yu, R. Wu, J. Zhang, S. Lu, L. Liu, A. Kortylewski, C. Theobalt, and E. Xing, "Multimodal image synthesis and editing: The generative ai era," *IEEE Transactions on Pattern Analysis and Machine Intelligence*, vol. 45, no. 12, pp. 15098–15119, 2023.
- [3] N. Zhang and H. Tang, "Text-to-image synthesis: A decade survey," 2024. [Online]. Available: https://arxiv.org/abs/2411.16164
- [4] S. Lu, J. Guo, J. R. Zimmer-Dauphinee, J. M. Nieusma, X. Wang, P. VanValkenburgh, S. A. Wernke, and Y. Huo, "Ai foundation models in remote sensing: A survey," *arXiv preprint arXiv:2408.03464*, 2024.
- [5] A. Xiao, W. Xuan, J. Wang, J. Huang, D. Tao, S. Lu, and N. Yokoya, "Foundation models for remote sensing and earth observation: A survey," 2024. [Online]. Available: https://arxiv.org/abs/2410.16602
- [6] Y. Zhou, L. Feng, Y. Ke, X. Jiang, J. Yan, X. Yang, and W. Zhang, "Towards vision-language geo-foundation model: A survey," *arXiv preprint arXiv:2406.09385*, 2024.
- [7] Y. Xu, W. Yu, P. Ghamisi, M. Kopp, and S. Hochreiter, "Txt2imgmhn: Remote sensing image generation from text using modern hopfield networks," *IEEE Transactions on Image Processing*, vol. 32, pp. 5737– 5750, 2023.
- [8] Z. Yu, C. Liu, L. Liu, Z. Shi, and Z. Zou, "Metaearth: A generative foundation model for global-scale remote sensing image generation," 2024. [Online]. Available: https://arxiv.org/abs/2405.13570
- [9] M. Espinosa and E. J. Crowley, "Generate your own scotland: Satellite image generation conditioned on maps," *arXiv preprint arXiv:2308.16648*, 2023.
- [10] X. X. Zhu, D. Tuia, L. Mou, G.-S. Xia, L. Zhang, F. Xu, and F. Fraundorfer, "Deep learning in remote sensing: A comprehensive review and list of resources," *IEEE Geoscience and Remote Sensing Magazine*, vol. 5, no. 4, pp. 8–36, 2017.

- [11] D. Tuia, K. Schindler, B. Demir, X. X. Zhu, M. Kochupillai, S. Džeroski, J. N. van Rijn, H. H. Hoos, F. Del Frate, M. Datcu, V. Markl, B. Le Saux, R. Schneider, and G. Camps-Valls, "Artificial intelligence to advance earth observation: A review of models, recent trends, and pathways forward," *IEEE Geoscience and Remote Sensing Magazine*, pp. 2–25, 2024.
- [12] K. Chen, C. Liu, H. Chen, H. Zhang, W. Li, Z. Zou, and Z. Shi, "Rsprompter: Learning to prompt for remote sensing instance segmentation based on visual foundation model," *IEEE Transactions on Geoscience and Remote Sensing*, 2024.
- [13] K. Chen, W. Li, S. Lei, J. Chen, X. Jiang, Z. Zou, and Z. Shi, "Continuous remote sensing image super-resolution based on context interaction in implicit function space," *IEEE Transactions on Geoscience* and Remote Sensing, vol. 61, pp. 1–16, 2023.
- [14] C. Liu, K. Chen, H. Zhang, Z. Qi, Z. Zou, and Z. Shi, "Change-agent: Toward interactive comprehensive remote sensing change interpretation and analysis," *IEEE Transactions on Geoscience and Remote Sensing*, vol. 62, pp. 1–16, 2024.
- [15] B. Qu, X. Li, D. Tao, and X. Lu, "Deep semantic understanding of high resolution remote sensing image," in 2016 International conference on computer, information and telecommunication systems (Cits). IEEE, 2016, pp. 1–5.
- [16] X. Lu, B. Wang, X. Zheng, and X. Li, "Exploring models and data for remote sensing image caption generation," *IEEE Transactions on Geoscience and Remote Sensing*, vol. 56, no. 4, pp. 2183–2195, 2018.
- [17] P. Dhariwal and A. Nichol, "Diffusion models beat gans on image synthesis," Advances in neural information processing systems, vol. 34, pp. 8780–8794, 2021.
- [18] R. Rombach, A. Blattmann, D. Lorenz, P. Esser, and B. Ommer, "Highresolution image synthesis with latent diffusion models," in *Proceedings* of the IEEE/CVF conference on computer vision and pattern recognition, 2022, pp. 10684–10695.
- [19] A. Radford, J. W. Kim, C. Hallacy, A. Ramesh, G. Goh, S. Agarwal, G. Sastry, A. Askell, P. Mishkin, J. Clark *et al.*, "Learning transferable visual models from natural language supervision," in *International conference on machine learning*. PMLR, 2021, pp. 8748–8763.
- [20] O. Ronneberger, P. Fischer, and T. Brox, "U-net: Convolutional networks for biomedical image segmentation," in *International Conference on Medical image computing and computer-assisted intervention*. Springer, 2015, pp. 234–241.
- [21] Q. Cheng, H. Huang, Y. Xu, Y. Zhou, H. Li, and Z. Wang, "Nwpucaptions dataset and mlca-net for remote sensing image captioning," *IEEE Transactions on Geoscience and Remote Sensing*, vol. 60, pp. 1– 19, 2022.
- [22] Z. Zhang, T. Zhao, Y. Guo, and J. Yin, "Rs5m and georsclip: A large scale vision-language dataset and a large vision-language model for remote sensing," *IEEE Transactions on Geoscience and Remote Sensing*, 2024.
- [23] C. Zhang, C. Zhang, M. Zhang, and I. S. Kweon, "Text-toimage diffusion models in generative ai: A survey," *arXiv preprint* arXiv:2303.07909, 2023.
- [24] C. Liu, R. Zhao, H. Chen, Z. Zou, and Z. Shi, "Remote sensing image change captioning with dual-branch transformers: A new method and a large scale dataset," *IEEE Transactions on Geoscience and Remote Sensing*, vol. 60, pp. 1–20, 2022.
- [25] C. Liu, R. Zhao, J. Chen, Z. Qi, Z. Zou, and Z. Shi, "A decoupling paradigm with prompt learning for remote sensing image change captioning," *IEEE Transactions on Geoscience and Remote Sensing*, 2023.
- [26] I. Goodfellow, J. Pouget-Abadie, M. Mirza, B. Xu, D. Warde-Farley, S. Ozair, A. Courville, and Y. Bengio, "Generative adversarial networks," *Communications of the ACM*, vol. 63, no. 11, pp. 139–144, 2020.
- [27] M. Tao, H. Tang, F. Wu, X.-Y. Jing, B.-K. Bao, and C. Xu, "Df-gan: A simple and effective baseline for text-to-image synthesis," in *Proceedings* of the IEEE/CVF conference on computer vision and pattern recognition, 2022, pp. 16515–16525.
- [28] P. Esser, R. Rombach, and B. Ommer, "Taming transformers for highresolution image synthesis," in *Proceedings of the IEEE/CVF conference* on computer vision and pattern recognition, 2021, pp. 12873–12883.
- [29] Y. Zhou, R. Zhang, C. Chen, C. Li, C. Tensmeyer, T. Yu, J. Gu, J. Xu, and T. Sun, "Towards language-free training for text-to-image generation," in *Proceedings of the IEEE/CVF conference on computer* vision and pattern recognition, 2022, pp. 17907–17917.
- [30] M. Tao, B.-K. Bao, H. Tang, and C. Xu, "Galip: Generative adversarial clips for text-to-image synthesis," in *Proceedings of the IEEE/CVF Conference on Computer Vision and Pattern Recognition*, 2023, pp. 14214–14223.

- [31] S. Ye, H. Wang, M. Tan, and F. Liu, "Recurrent affine transformation for text-to-image synthesis," *IEEE Transactions on Multimedia*, vol. 26, pp. 462–473, 2023.
- [32] X. Pan, A. Tewari, T. Leimkühler, L. Liu, A. Meka, and C. Theobalt, "Drag your gan: Interactive point-based manipulation on the generative image manifold," in ACM SIGGRAPH 2023 Conference Proceedings, 2023, pp. 1–11.
- [33] M. Mirza, "Conditional generative adversarial nets," *arXiv preprint arXiv:1411.1784*, 2014.
- [34] H. Zhang, T. Xu, H. Li, S. Zhang, X. Wang, X. Huang, and D. N. Metaxas, "Stackgan: Text to photo-realistic image synthesis with stacked generative adversarial networks," in *Proceedings of the IEEE international conference on computer vision*, 2017, pp. 5907–5915.
- [35] T. Xu, P. Zhang, Q. Huang, H. Zhang, Z. Gan, X. Huang, and X. He, "Attngan: Fine-grained text to image generation with attentional generative adversarial networks," in *Proceedings of the IEEE conference* on computer vision and pattern recognition, 2018, pp. 1316–1324.
- [36] T. Qiao, J. Zhang, D. Xu, and D. Tao, "Mirrorgan: Learning text-toimage generation by redescription," in *Proceedings of the IEEE/CVF* conference on computer vision and pattern recognition, 2019, pp. 1505– 1514.
- [37] M. Kang, J.-Y. Zhu, R. Zhang, J. Park, E. Shechtman, S. Paris, and T. Park, "Scaling up gans for text-to-image synthesis," in *Proceedings of the IEEE/CVF Conference on Computer Vision and Pattern Recognition*, 2023, pp. 10124–10134.
- [38] Y. Xu, Y. Zhao, Z. Xiao, and T. Hou, "Ufogen: You forward once large scale text-to-image generation via diffusion gans," in *Proceedings of the IEEE/CVF Conference on Computer Vision and Pattern Recognition*, 2024, pp. 8196–8206.
- [39] J. Gui, Z. Sun, Y. Wen, D. Tao, and J. Ye, "A review on generative adversarial networks: Algorithms, theory, and applications," *IEEE transactions on knowledge and data engineering*, vol. 35, no. 4, pp. 3313– 3332, 2021.
- [40] A. Jabbar, X. Li, and B. Omar, "A survey on generative adversarial networks: Variants, applications, and training," ACM Computing Surveys (CSUR), vol. 54, no. 8, pp. 1–49, 2021.
- [41] A. Ramesh, M. Pavlov, G. Goh, S. Gray, C. Voss, A. Radford, M. Chen, and I. Sutskever, "Zero-shot text-to-image generation," in *International conference on machine learning*. Pmlr, 2021, pp. 8821–8831.
- [42] M. Ding, Z. Yang, W. Hong, W. Zheng, C. Zhou, D. Yin, J. Lin, X. Zou, Z. Shao, H. Yang *et al.*, "Cogview: Mastering text-to-image generation via transformers," *Advances in neural information processing systems*, vol. 34, pp. 19822–19835, 2021.
- [43] J. Yu, Y. Xu, J. Y. Koh, T. Luong, G. Baid, Z. Wang, V. Vasudevan, A. Ku, Y. Yang, B. K. Ayan *et al.*, "Scaling autoregressive models for content-rich text-to-image generation," *arXiv preprint arXiv:2206.10789*, vol. 2, no. 3, p. 5, 2022.
- [44] W. He, S. Fu, M. Liu, X. Wang, W. Xiao, F. Shu, Y. Wang, L. Zhang, Z. Yu, H. Li *et al.*, "Mars: Mixture of auto-regressive models for fine-grained text-to-image synthesis," *arXiv preprint arXiv:2407.07614*, 2024.
- [45] O. Gafni, A. Polyak, O. Ashual, S. Sheynin, D. Parikh, and Y. Taigman, "Make-a-scene: Scene-based text-to-image generation with human priors," in *European Conference on Computer Vision*. Springer, 2022, pp. 89–106.
- [46] C. Liu, K. Chen, B. Chen, H. Zhang, Z. Zou, and Z. Shi, "Rscama: Remote sensing image change captioning with state space model," *IEEE Geoscience and Remote Sensing Letters*, 2024.
- [47] K. Tian, Y. Jiang, Z. Yuan, B. Peng, and L. Wang, "Visual autoregressive modeling: Scalable image generation via next-scale prediction," arXiv preprint arXiv:2404.02905, 2024.
- [48] Y. He, F. Chen, Y. He, S. He, H. Zhou, K. Zhang, and B. Zhuang, "Zipar: Accelerating autoregressive image generation through spatial locality," *arXiv preprint arXiv:2412.04062*, 2024.
- [49] B. Chen, L. Liu, C. Liu, Z. Zou, and Z. Shi, "Spectral-cascaded diffusion model for remote sensing image spectral super-resolution," *IEEE Transactions on Geoscience and Remote Sensing*, vol. 62, pp. 1–14, 2024.
- [50] J. Ho, A. Jain, and P. Abbeel, "Denoising diffusion probabilistic models," Advances in neural information processing systems, vol. 33, pp. 6840– 6851, 2020.
- [51] A. Nichol, P. Dhariwal, A. Ramesh, P. Shyam, P. Mishkin, B. McGrew, I. Sutskever, and M. Chen, "Glide: Towards photorealistic image generation and editing with text-guided diffusion models," *arXiv preprint* arXiv:2112.10741, 2021.

- [52] A. Ramesh, P. Dhariwal, A. Nichol, C. Chu, and M. Chen, "Hierarchical text-conditional image generation with clip latents," *arXiv preprint arXiv:2204.06125*, vol. 1, no. 2, p. 3, 2022.
- [53] R. Rombach, A. Blattmann, and B. Ommer, "Text-guided synthesis of artistic images with retrieval-augmented diffusion models," *arXiv* preprint arXiv:2207.13038, 2022.
- [54] N. Huang, F. Tang, W. Dong, and C. Xu, "Draw your art dream: Diverse digital art synthesis with multimodal guided diffusion," in *Proceedings* of the 30th ACM International Conference on Multimedia, 2022, pp. 1085–1094.
- [55] G. Couairon, J. Verbeek, H. Schwenk, and M. Cord, "Diffedit: Diffusionbased semantic image editing with mask guidance," *arXiv preprint* arXiv:2210.11427, 2022.
- [56] B. Kawar, S. Zada, O. Lang, O. Tov, H. Chang, T. Dekel, I. Mosseri, and M. Irani, "Imagic: Text-based real image editing with diffusion models," in *Proceedings of the IEEE/CVF Conference on Computer Vision and Pattern Recognition*, 2023, pp. 6007–6017.
- [57] U. Singer, A. Polyak, T. Hayes, X. Yin, J. An, S. Zhang, Q. Hu, H. Yang, O. Ashual, O. Gafni *et al.*, "Make-a-video: Text-to-video generation without text-video data," *arXiv preprint arXiv:2209.14792*, 2022.
- [58] J. Ho, W. Chan, C. Saharia, J. Whang, R. Gao, A. Gritsenko, D. P. Kingma, B. Poole, M. Norouzi, D. J. Fleet *et al.*, "Imagen video: High definition video generation with diffusion models," *arXiv preprint arXiv:2210.02303*, 2022.
- [59] X. Pan, P. Qin, Y. Li, H. Xue, and W. Chen, "Synthesizing coherent story with auto-regressive latent diffusion models," in *Proceedings of the IEEE/CVF Winter Conference on Applications of Computer Vision*, 2024, pp. 2920–2930.
- [60] L. Zhang, A. Rao, and M. Agrawala, "Adding conditional control to text-to-image diffusion models," in *Proceedings of the IEEE/CVF International Conference on Computer Vision*, 2023, pp. 3836–3847.
- [61] Y. Shi, C. Xue, J. H. Liew, J. Pan, H. Yan, W. Zhang, V. Y. Tan, and S. Bai, "Dragdiffusion: Harnessing diffusion models for interactive point-based image editing," in *Proceedings of the IEEE/CVF Conference* on Computer Vision and Pattern Recognition, 2024, pp. 8839–8849.
- [62] M. B. Bejiga, F. Melgani, and A. Vascotto, "Retro-remote sensing: Generating images from ancient texts," *IEEE Journal of Selected Topics* in Applied Earth Observations and Remote Sensing, vol. 12, no. 3, pp. 950–960, 2019.
- [63] M. B. Bejiga, G. Hoxha, and F. Melgani, "Retro-remote sensing with doc2vec encoding," in 2020 Mediterranean and Middle-East Geoscience and Remote Sensing Symposium (M2GARSS). IEEE, 2020, pp. 89–92.
- [64] —, "Improving text encoding for retro-remote sensing," *IEEE Geoscience and Remote Sensing Letters*, vol. 18, no. 4, pp. 622–626, 2021.
- [65] Q. Le and T. Mikolov, "Distributed representations of sentences and documents," in *International conference on machine learning*. PMLR, 2014, pp. 1188–1196.
- [66] R. Zhao and Z. Shi, "Text-to-remote-sensing-image generation with structured generative adversarial networks," *IEEE Geoscience and Remote Sensing Letters*, vol. 19, pp. 1–5, 2021.
- [67] C. Chen, H. Ma, G. Yao, N. Lv, H. Yang, C. Li, and S. Wan, "Remote sensing image augmentation based on text description for waterside change detection," *Remote Sensing*, vol. 13, no. 10, p. 1894, 2021.
- [68] H. Ramsauer, B. Schäfl, J. Lehner, P. Seidl, M. Widrich, T. Adler, L. Gruber, M. Holzleitner, M. Pavlović, G. K. Sandve *et al.*, "Hopfield networks is all you need," *arXiv preprint arXiv:2008.02217*, 2020.
- [69] A. Van Den Oord, O. Vinyals et al., "Neural discrete representation learning," Advances in neural information processing systems, vol. 30, 2017.
- [70] S. Khanna, P. Liu, L. Zhou, C. Meng, R. Rombach, M. Burke, D. B. Lobell, and S. Ermon, "Diffusionsat: A generative foundation model for satellite imagery," in *The Twelfth International Conference on Learning Representations*, 2023.
- [71] D. Tang, X. Cao, X. Hou, Z. Jiang, J. Liu, and D. Meng, "Crs-diff: Controllable remote sensing image generation with diffusion model," *IEEE Transactions on Geoscience and Remote Sensing*, vol. 62, pp. 1– 14, 2024.
- [72] A. Sebaq and M. ElHelw, "Rsdiff: Remote sensing image generation from text using diffusion model," *Neural Computing and Applications*, pp. 1–9, 2024.
- [73] C. Saharia, W. Chan, S. Saxena, L. Li, J. Whang, E. L. Denton, K. Ghasemipour, R. Gontijo Lopes, B. Karagol Ayan, T. Salimans et al., "Photorealistic text-to-image diffusion models with deep language understanding," Advances in neural information processing systems, vol. 35, pp. 36479–36494, 2022.

- [74] Y. Long, G.-S. Xia, S. Li, W. Yang, M. Y. Yang, X. X. Zhu, L. Zhang, and D. Li, "On creating benchmark dataset for aerial image interpretation: Reviews, guidances, and million-aid," *IEEE Journal of selected topics in applied earth observations and remote sensing*, vol. 14, pp. 4205–4230, 2021.
- [75] M. Mendieta, B. Han, X. Shi, Y. Zhu, and C. Chen, "Towards geospatial foundation models via continual pretraining," in *Proceedings of the IEEE/CVF International Conference on Computer Vision*, 2023, pp. 16806–16816.
- [76] Y. Wang, N. A. A. Braham, Z. Xiong, C. Liu, C. M. Albrecht, and X. X. Zhu, "Ssl4eo-s12: A large-scale multimodal, multitemporal dataset for self-supervised learning in earth observation [software and data sets]," *IEEE Geoscience and Remote Sensing Magazine*, vol. 11, no. 3, pp. 98–106, 2023.
- [77] Z. Wang, R. Prabha, T. Huang, J. Wu, and R. Rajagopal, "Skyscript: A large and semantically diverse vision-language dataset for remote sensing," in *Proceedings of the AAAI Conference on Artificial Intelligence*, vol. 38, no. 6, 2024, pp. 5805–5813.
- [78] K. Li, G. Wan, G. Cheng, L. Meng, and J. Han, "Object detection in optical remote sensing images: A survey and a new benchmark," *ISPRS journal of photogrammetry and remote sensing*, vol. 159, pp. 296–307, 2020.
- [79] H. Li, X. Dou, C. Tao, Z. Hou, J. Chen, J. Peng, M. Deng, and L. Zhao, "Rsi-cb: A large scale remote sensing image classification benchmark via crowdsource data," arXiv preprint arXiv:1705.10450, 2017.
- [80] J. Achiam, S. Adler, S. Agarwal, L. Ahmad, I. Akkaya, F. L. Aleman, D. Almeida, J. Altenschmidt, S. Altman, S. Anadkat *et al.*, "Gpt-4 technical report," *arXiv preprint arXiv:2303.08774*, 2023.
- [81] J. Ho and T. Salimans, "Classifier-free diffusion guidance," arXiv preprint arXiv:2207.12598, 2022.
- [82] C. Szegedy, V. Vanhoucke, S. Ioffe, J. Shlens, and Z. Wojna, "Rethinking the inception architecture for computer vision," in *Proceedings of the IEEE conference on computer vision and pattern recognition*, 2016, pp. 2818–2826.
- [83] S. Ruan, Y. Zhang, K. Zhang, Y. Fan, F. Tang, Q. Liu, and E. Chen, "Dae-gan: Dynamic aspect-aware gan for text-to-image synthesis," in *Proceedings of the IEEE/CVF international conference on computer* vision, 2021, pp. 13960–13969.
- [84] E. J. Hu, Y. Shen, P. Wallis, Z. Allen-Zhu, Y. Li, S. Wang, L. Wang, and W. Chen, "Lora: Low-rank adaptation of large language models," arXiv preprint arXiv:2106.09685, 2021.